


State Road (SR) 838/Sunrise Blvd from SR 5/US-1/Searstown to E of NE 10th Ave Financial Management Number: 441721-1-52-01





Public Meeting August 11, 2021 THE PRESENTATION WILL BEGIN AT 6:00 PM



State Road (SR) 838/Sunrise Blvd from SR 5/US-1/Searstown to E of NE 10th Ave Financial Management Number: 441721-1-52-01





Introductions



Meet the Team



Brad Salisbury, P.E. Design Project Manager FDOT



Elio Espino, P.E. Signalization and Lighting A&P Consulting Transportation Engineers



Kris McKirdy, P.E. Lead Designer FDOT



Eric D. Lindstrom, P.E. Sr. TSM&O Engineer A&P Consulting Transportation Engineers



Jamie Polidora, P.E. Designer FDOT



Walna Calixte Community Outreach Specialist Infinite Source Communications Group



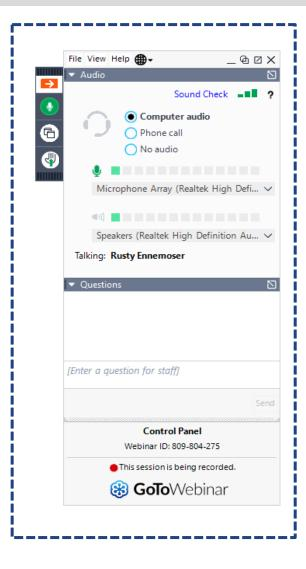
Agenda

- **1. Technical Information**
- 2. Non-Discrimination Policy and Rules of Engagement
- 3. Project Location and Overview
- 4. Proposed Improvements
- **5. Temporary Traffic Control Plan**
- 6. Project Schedule and Cost
- 7. Questions and Answers
- 8. Closing and Contact Information



Technical Information








Public Meeting - Public Notice







Social media



Non-Discrimination Policy and Rules of Engagement



Non-Discrimination Policy



The Florida Department of Transportation complies with various non-discrimination laws and regulations, including: Title VI of the Civil Rights Act of 1964

This meeting is being held without regard to race, color, national origin, age, sex, religion, disability, or family status.

For questions or concerns, you may contact either:

District Four

Florida Department of Transportation District 4 Title VI Coordinator Sharon SinghHagyan

- 3400 West Commercial Boulevard Fort Lauderdale, Florida 33309
- (954) 777-4190
- Sharon.SinghHagyan@dot.state.fl.us

Tallahassee Office

Florida Department of Transportation State Title VI Coordinator Jacqueline Paramore

- 605 Suwannee Street, MS 65
 Tallahassee, Florida 32399
- (850) 414-4753
- Jacqueline.Paramore@dot.state.fl.us



Rules of Engagement



- This Public Meeting is being recorded.
- If you experience technical difficulties, please contact **1-800- 418-0524** so that a member of our technical support team may assist you.
- All attendees will remain muted throughout the Meeting.
- Attendees are also welcome to submit any questions/comments using the GoToWebinar control panel at any time or use the "**Raise Hand**" button on your control panel and a member of our team will respond/unmute you during the open discussion.
- If you are participating via Telephone and have questions/comments, feel free to submit them to FDOT Project Manager Brad Salisbury, P.E. via email after the meeting and a response will be provided.

Project Location and Overview



Project Limits: SR 5/US 1/Searstown from NE 9th ST to NE 10th Ave and SR838/Sunrise Blvd from NE 4th Ave to SR 5/US 1/Searstown





Project Overview

Proposed Improvements:

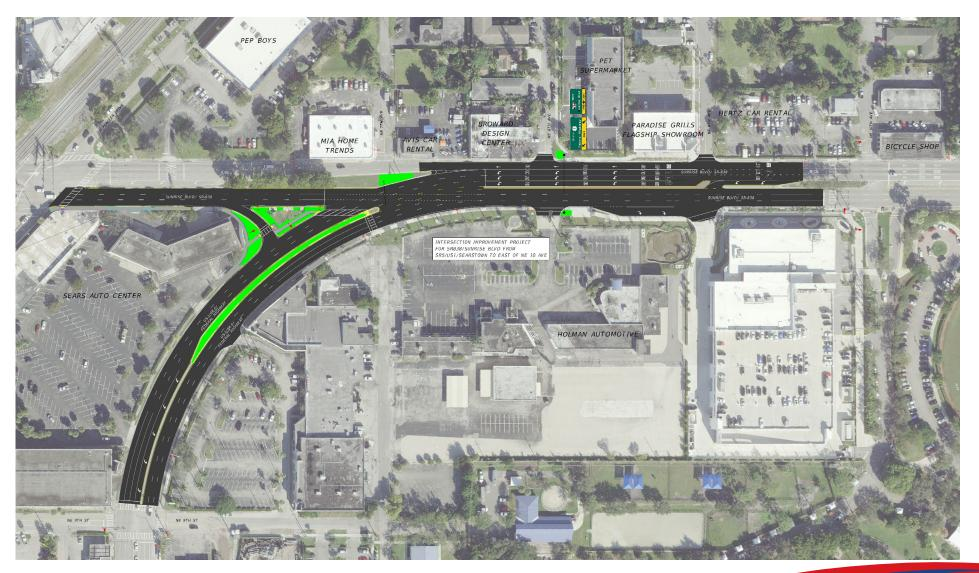
- Adding a third westbound left turn lane at SR 838/Sunrise Blvd and SR 5/US-1/Searstown
- Improving traffic signals
- Upgrade curb ramps to latest standards
- Lighting upgrades
- Median access change for eastbound SR 5/SR 838 at NE 9th Ave
- Milling and resurfacing
- Upgrading signing and pavement markings
- Project Length: 0.618 miles



Proposed Improvements



Proposed Improvements SR 5/US 1/Searstown from NE 9th ST to NE 10th Ave and SR838/Sunrise Blvd from NE 4th Ave to SR 5/US 1/Searstown



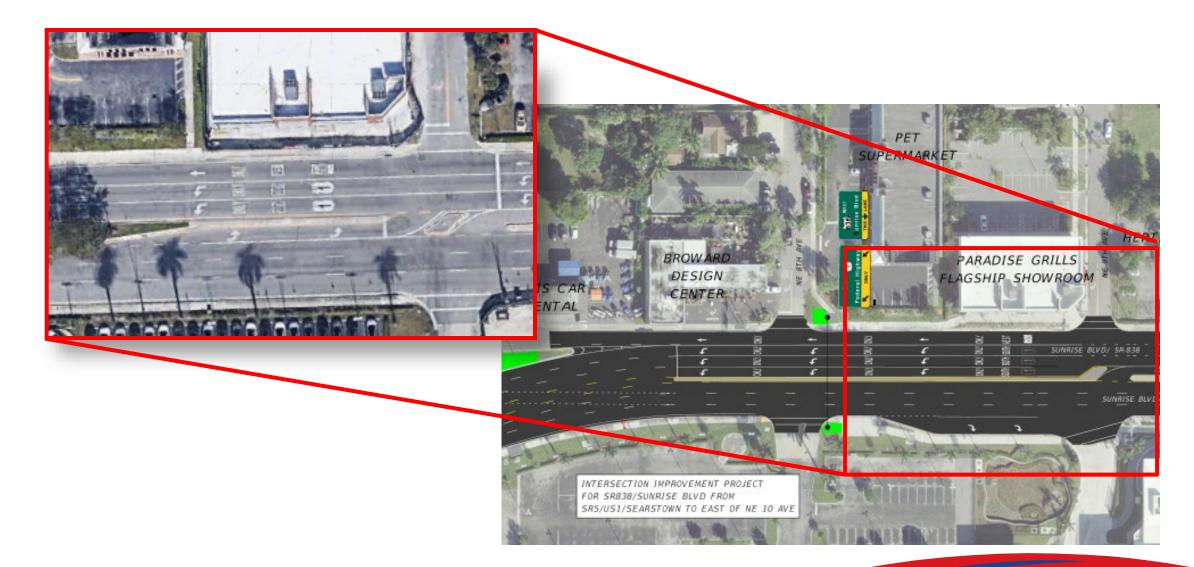


Proposed Improvements SR 5/US 1/Searstown from NE 9th ST to NE 10th Ave and SR838/Sunrise Blvd from NE 4th Ave to SR 5/US 1/Searstown






Proposed Median Access Change for eastbound SR 5 / SR 838 at NE 9th Ave





Proposed Improvements SR 5/US 1/Searstown from NE 9th ST to NE 10th Ave and SR838/Sunrise Blvd from NE 4th Ave to SR 5/US 1/Searstown





Temporary Traffic Control Plan



Temporary Traffic Control Plan

- Work will be done in phases to reduce the impacts of construction in the community
- Lane closures are planned during non-peak hours
- Nighttime detour planned for overhead sign construction
- Milling and resurfacing will be performed at night
- Driveways to properties and street access will always be maintained during construction



Project Schedule and Cost



Project Schedule and Cost

Estimated Construction Start: Spring 2022

Estimated Completion: Early 2023

Estimated Construction Cost: \$1.5 Million



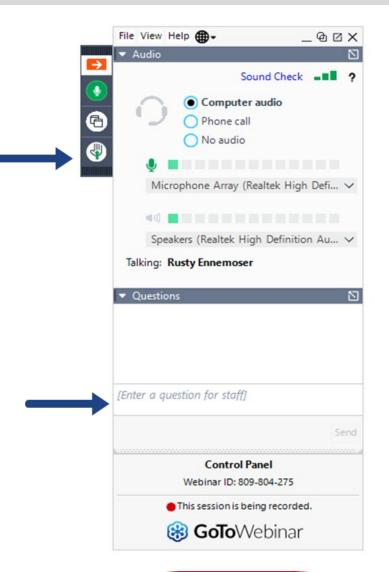


Questions and Answers



Questions and Answers

- Attendees are welcome to ask a question or provide a comment, by utilizing the question panel or "Raise Hand" button on the GoToWebinar control panel. Once your microphone is unmuted, please provide your full name first and then your question/comment. Your microphone will remain unmuted until the question/comment has been fully addressed
- If your question is not responded to during the event, a response will be provided in writing following the Public Meeting.





Closing and Contact Information



Additional Comments/Questions

Please submit your comments by August 22, 2021



provided later.

All comments and questions are part of the **Public Record**.

All registrants will receive a link to the **meeting recording**.



Contact Information

If you have additional questions, please contact Brad Salisbury, P.E. – FDOT Project Manager at:

Brad.Salisbury@dot.state.fl.us









Safe Summer Travel



Thank you! Please complete our **exit survey!**

