



# CASE COMMENT REPORT

CASE NO. UDP-S24005

DEVELOPMENT SERVICES DEPARTMENT 700 NW 19<sup>TH</sup> AVENUE FORT LAUDERDALE, FLORIDA 33311 URBAN DESIGN AND PLANNING DIVISION 954-828-6520 www.fortlauderdale.gov



# CITY OF FORT LAUDERDALE



# CASE INFORMATION

CASE: UDP-S24005

MEETING DATE: February 27, 2024

**REQUEST:** Site Plan Level III Review: Conditional Use for

Building Height above 150 Feet, Waterway Use,

and Yard Modification Request for 44-unit

Multifamily Development

**APPLICANT:** 900 Intracoastal Drive, LLC.

**AGENT:** Courtney Crush, Crush Law, P.A.

**PROJECT NAME:** 900 Intracoastal

**PROPERTY ADDRESS:** 900 Intracoastal Drive

**ZONING DISTRICT:** Residential Multifamily High Rise/High Density

(RMH-60)

LAND USE: High Density Residential

COMMISSION DISTRICT: 1 - John Herbst

NEIGHBORHOOD ASSOCIATION: N/A

CASE PLANNER: Yvonne Redding

#### RESUBMITTAL INFORMATION

- Applicant must provide written responses to all DRC comments contained herein.
- Written responses must specify revisions made to the plans and indicate the sheet.
- Resubmitted plan sets must be accompanied by responses to be accepted.
- Any additional documentation must be provided at time of resubmittal.
- Resubmittals must be conducted through the City's online citizen's portal LauderBuild.
- Questions can be directed to the Case Planner assigned to the case.

DRC Comment Report: BUILDING Member: Noel Zamora, P.E., S.I. NZamora@fortlauderdale.gov 954-828-5536

Case Number: UDP-S24005

### **CASE COMMENTS:**

Please provide a response to the following:

- 1. Update the building code references to the current 2023 Florida Building Code-Eight Edition
- 2. Show allowable height, allowable number of stories, and allowable area compliance per Chapter 5 of the 2023 FBC.
- 3. Specify fire-resistance rating requirements based on building separation and construction type per Table 601 and 602 of the 2023 FBC.
- 4. Provide occupancy loads with compliant life safety egress design per Chapter 10 of the 2023 FBC.
- 5. Dimension accessibility requirements to site per 2023 FBC Accessibility Code
- 6. Exits are intended to discharge directly to the exterior of the building; however, an exception to the requirements for the continuity of interior exit stairways is permitted where a maximum of 50 percent of the exits pass through areas on the level of exit discharge. Provide calculations showing compliance with section 1028.1.1 of the 2023 FBC.
- 7. Exterior exit door must be readily visible and identifiable from interior exit stairways terminating at a lobby per section 1028.1.1.1 of the FBC. Interior exit stairways terminating at lobby do not comply with section 1028.1.1.1 of the 2023 FBC.
- 8. Parking facilities that provide valet parking services shall provide at least one passenger loading zone complying with section 503 the 2023 FBC Accessibility Volume.
- 9. Provide accessible parking spaces in accordance with the Fair Housing ACT and the 2023 FBC Accessibility Volume.
- 10. Show that the separation distance between exit access stairways meet the requirements of section 1007 of the 2023 FBC.
- 11. Show that the openings in the exterior walls meet the requirements of Table 705.8 of the 2023 FBC.

# **GENERAL COMMENTS**

The following comments are for informational purposes. Please consider the following prior to submittal for Final DRC:

- 1. The Florida Building Code shall apply to the construction, alteration, movement, enlargement, replacement, repair, equipment, use and occupancy, location, maintenance, removal and demolition of every building or structure or any appurtenances connected or attached to such buildings or structures.
- 2. All projects must consider safeguards during the construction process. FBC Chapter 33 delineates various safeguards that may apply during the construction phase. All structures associated with the protection of pedestrians will require a separate permit. A licensed professional must sign and seal the plans and specifications.
- 3. The City of Fort Lauderdale is a participating municipality in the National Flood Insurance Program (NFIP). The requirements specific to the City of Fort Lauderdale can be found in

#### Chapter 14 - FLOODPLAIN MANAGEMENT of the Code of Ordinances and accessed at;

a. https://library.municode.com/fl/fort\_lauderdale/codes/code\_of\_ordinances?nodeld=COOR\_CH 14FLMA

# Please consider the following prior to submittal for Building Permit:

- 1. On December 31st, 2020 the 7th Edition of the Florida Building Code was adopted. All work described in Section 101.2, of the Broward County Administrative portion of the Florida Building Code, will govern the administration and enforcement of the proposed work. Each building and or structure will require a separate permit. The following websites will assist in the design considerations:
  - b. https://www.fortlauderdale.gov/government/departments-a-h/development-services/building-services
  - c. https://floridabuilding.org/bc/bc\_default.aspx
  - d. http://www.broward.org/codeappeals/pages/default.aspx

954-828-5868

Case Number: UDP-S24005 - 900 Intracoastal Drive

# **CASE COMMENTS:**

Prior to Planning and Zoning Board Meeting or Final DRC sign-off, please provide updated plans and written response to the following review comments:

- 1. Provide 10' x 15' (min.) permanent sewer Easement for any first private sanitary sewer manhole located within the proposed development (for City Maintenance access); show / label delineation in the plans as appropriate.
  - a. No other structures/utilities shall be located within the easement.
- 2. Water meters shall be located within the public sidewalk.
- 3. Provide disposition of existing utilities on-site and within the adjacent right of way that may be impacted by the proposed development. Label information on plans (i.e. utility to remain/ be relocated/ removed). Provide correspondence from utility owner (as applicable) and depict any additional requirements they may have on plan (i.e. easements). Utilities include but are not limited to above and underground water, sewer, drainage, electrical, communications, light/power poles, down guys, fire hydrants, manholes, etc.
  - a. Provide proposed relocation for the existing utility pole located at the south end of the property.
- 4. Proposed required on-site improvements shall not be constructed within existing right of way.
  - a. Stop sign at the north end of the property on sheet C3.00 shall be located on-site.
- 5. The entrance along the south end of the property shall be a maximum of 15ft wide and the additional pavement/striped area shall be eliminated.
- 6. On sheet C3.00 "DO NOT ENTER" signs shall be placed at the northern end of the one-way drive.
- 7. Clearly indicate on plans the limits of construction and how the proposed improvements will transition into the existing (on-site and off-site) as applicable.
  - a. The sidewalk along Intracoastal Drive at the north end shall continue along the property line and through the proposed driveway. The transition to avoid the conflict with the existing concrete power pole shall occur just before.
- 8. Depict/ label existing/ proposed stop sign/ bar on right of way adjacent to the site and on driveway connections to right of way as applicable.
- 9. Per ULDR Section 47-19.3 (Seawall Ordinance): the top of seawall for redeveloped property shall be between elevation 3.9 feet NAVD88 (minimum height) and FEMA base flood elevation for the property (maximum height) except as described under ULDR Section 47-19.3.f; allowance for fixed docks to extend 10 inches above the adjacent seawall; allowance for floating docks and requirement that they be permitted and permanently attached.
- 10. Clearly depict trash enclosure on site plan.

954-828-5868

- a. Ensure sufficient height clearance is provided within the garage for truck access.
- 11. Proposed grading at property line shall not be design higher than crown of the road elevations.
- 12. Ft. Lauderdale Revised Flood Ordinance No. C-23-46, Sec 14-13,d,1a. Site improvements, utilities, and limitations.
  - d. Limitations on placement of fill. Subject to the limitations of this chapter, fill shall be designed to be stable under conditions of flooding including rapid rise and rapid drawdown of floodwaters, prolonged inundation, and protection against flood-related erosion and scour. (1) Nonstructural fill in special flood hazard areas and non-special flood hazard areas. Nonstructural fill in special flood hazard areas and non-special flood hazard areas shall:
    - a. Not raise the existing grade of a site on the outside of the footprint of the foundation to a grade that is higher than the average of the existing grade plus one (1) foot or the average height of the back of sidewalk or crown-of-road, whichever is lower. Additional fill to raise the grade higher than this limitation is permitted only if approved by the City Engineer.
- 13. Per ULDR Sec. 47-20.13.D On-site stormwater retention shall be provided in accordance with the requirements of the regulatory authority with jurisdiction over stormwater management System. Therefore, please provide drainage calculation showing proposed design will meet applicable South Florida Water Management District design criteria.
- 14. Drainage mitigation is required for any impacts within adjacent City of Fort Lauderdale Right-of-Way, such as increased runoff, additional impervious areas, and reduction of existing storage or treatment (i.e. swale areas). Engineer of Record (EOR) shall evaluate the adjacent City roadway system capacity and demonstrate that the proposed improvements will not negatively impact the City's existing drainage system, and provide recommendations in compliance with the City's Comprehensive Plan (i.e. meets or exceeds the 5-year/1-day storm event drainage criteria).
- 15. Please provide reasonable assurances that the drainage system will be able to be effectively operated and maintained. Response shall include the following at a minimum:
  - a. Provide plans demonstrating how will the drainage structures will be accessible by equipment required to maintain the system and or replaced the system in the event of failure.
- 16. Show and label all existing and proposed utilities (utility type, material and size) on civil and landscaping plans for potential conflict, per City Utility Atlas Maps). A min. 5 feet and 10 feet horizontal clearance horizontal separation is required between city utilities infrastructure and proposed small and large trees, respectively (including proposed water and sewer services to the development). Any new trees (located within or adjacent to City Right-of-Way) should be placed with sufficient horizontal and vertical distances (per City, County, and State guidelines) to / from City's public infrastructure, including stormwater assets, to allow for continued Public Works maintenance without obstruction. If this cannot be accommodated due to field conditions, then the developer shall relocate the existing City's public infrastructure to resolve the conflict(s) and to comply with City's, County's & State's engineering standards/permits/policies. Ensure separation is provided and include a note regarding horizontal clearance requirement on the landscape plans.
- 17. Comply with all the General Advisory DRC Information, please visit our website at <a href="https://www.fortlauderdale.gov/home/showdocument?id=30249">https://www.fortlauderdale.gov/home/showdocument?id=30249</a>
- 18. Advisory: If dewatering activities are anticipated, a notarized City dewatering affidavit shall be filed at City's building department when submitting a demolition or foundation permit along with any

954-828-5868

applicable dewatering permit form regulatory agencies such as the South Florida Water Management District or Broward County Department of Environmental Protection.

- 19. Prepare service demand calculations for water & wastewater services and obtain a letter of service availability from the City's Public Works Engineering Department in order to meet the City's adequacy requirements per ULDR Section 47-25.2 of the City's Code of Ordinances. Submit water and wastewater capacity availability request form and documents/plans at the City of Fort Lauderdale website.
  - Please be advised that the Public Works water & wastewater capacity allocation is valid up until the first extension request after Final DRC approval (i.e. 18 months to apply for construction permit and 24 months for issuance of building permit). After that, the developer must obtain an updated letter of service availability from the City's Public Works Engineering Department at (954)-828-8000 or visit us online at Public Works Department.
- 20. Pipe material for proposed sewer connection shall comply with the City's Sanitary Sewer Standard Details.
- 21. Water meters are to be placed in City Right of Way or within an easement. Provide gate valves at the water main taps. Water meters are to be placed within City Right of Way.
- 22. Propose to relocate the water connections to follow engineering standards.
- 23. Propose tapping sleeves and Corp stops at appropriate water line taps into the water main.
- 24. All proposed sewer manhole frame and covers shall follow City's Sanitary Sewer Standard Details for paved and unpaved areas.
- 25. Proposed trees shall be installed a min. 4 feet behind proposed curbs when adjacent to travel lanes and a min. 6 feet away from adjacent travel lanes when no curb is present.
- 26. Discuss if pedestrian lighting is proposed; if not, discuss the possibility of the addition of pedestrian lighting along City Right-of-Way, which requires perpetual maintenance by the Applicant via a Maintenance Agreement executed with the city. Please contact the Case Planner for details to match the area.
- 27. Provide Maintenance Agreement Area Exhibit, which provides a visual representation of the area within the adjacent public Right-of-Way (adjacent to the proposed development) to be maintained in perpetuity by the developer. Label whether the adjacent Right-of-Way is FDOT, BCHCED, or City jurisdiction, as well as label all proposed improvements, including asphalt and other specialty paving, specialty sidewalks, landscaping, irrigation, lighting, curb and gutter etc. that will be maintained by the Applicant throughout the life of the improvements.
- 28. Within adjacent City Right-of-Way, staging/storage will not be allowed, construction fence shall not encroach within intersection corner sight triangles, construction fence gates shall not swing into the public Right-of-Way
- 29. Proposed public and private improvements shall consider the construction limitation per Code of Ordinance Section 25-7 on all streets, alleys and sidewalks which are under the jurisdiction of the city, as these may be closed for construction for a period not to exceed seventy-two (72) hours.

954-828-5868

For Engineering General Advisory DRC Information, please visit our website at <a href="https://www.fortlauderdale.gov/home/showdocument?id=30249">https://www.fortlauderdale.gov/home/showdocument?id=30249</a>

Additional comments may be forthcoming at the DRC meeting and once additional/revised information is provided on plans.

DRC Comment Report: FLOODPLAIN MANAGEMENT

Member: Violia Cameron Vcameron@fortlauderdale.gov

954-828-5269

Case Number: UDP-S24005

# **CASE COMMENTS:**

Please provide a response to the following:

- 1. 2014 FEMA FIRM is AE 5/ AE 6. Structure lies in AE 5, 6.5 ft NAVD minimum FFE is acceptable.
- 2. C4.01: Flood Elevation and Proposed Finished Floor information-FEMA BFE is 5/6. Minimum DFE should be 6.4 ft NAVD, not 5.98 NAVD.
- 3. Variations in ground floor elevation have not been provided in detail. Provide elevation of utility rooms. The minimum required lowest floor and machinery elevation is BFE +1.4' NAVD. EXCEPTION: If the exact site specific BFE is provided based on the Flood Insurance Study, the exact site specific BFE +1' may be used. The BFE provided in the FIS will always be reviewed in conjunction with the FIRM. The BFE will not be allowed to be less than what is presented on the FIRM.

#### **GENERAL COMMENTS**

The following comments are for informational purposes.

- 1. On January 31, 2024, FEMA released the Letter of Final Determination. The 2020 FIRM has become the best available flood hazard data. The BFE has changed from AE 5/ AE6 to AE 7. Your DRC documents were submitted on January 26, 2024, grandfathering in your project with the 2014 FIRM, however, if you wish to be compliant with the 2020 FIRM, the minimum FFE would be 8.4 ft NAVD.
- 2. Refer to FEMA P-348 Protecting Building Utility Systems from Flood Damage
- 3. Additional comments may follow pending submission of the complete plan set.

DRC Comment Report: LANDSCAPE
Member: Mark Koenig
mkoenig@fortlauderdale.gov
954-828-7106

Case Number: UDP-S24005

# **CASE COMMENTS:**

Please provide a response to the following.

- 1. Please submit a certified ISA Arborist to provide the information as to the existing trees including the condition ratings that will be required for mitigation purposes. Please provide mitigation in equivalent replacement and in equivalent value. Please indicate how the mitigation will be provided on Landscape plans by providing, in tabular format, all required versus provided mitigation calculations. Here is a link to a city web page to help with mitigation calculations. https://www.fortlauderdale.gov/home/showpublisheddocument/67614/637889169624700000
- 2. The zoning of this property requires a minimum of 35 percent of the gross lot square footage shall be in landscaping, maintained by an irrigation system, as per ULDR 47-21.13. A&B. Please note that landscape or landscaping, as per ULDR 47-21.2.A.15, is defined at ground level and open to the sky. Porous pavers and landscape area underneath building overhang shall not be counted towards the requirement. The minimum twenty percent VUA required landscaping may be used toward fulfilling the gross thirty-five percent minimum.
- 3. As per ULDR 47-21.2.A, "net lot area" is defined as the total square footage of a parcel of land after subtracting the square footage area of any vehicular use area including the VUA required landscaping, building footprint, walls, walks and swimming pools or any other impervious area. The Sheet L-101 Landscape Code Requirements table uses several different net lot area sizes for calculations throughout. Please revise for consistency.
- 4. In order to improve the appearance of vehicular use areas and to protect and preserve the appearance, character and value of the surrounding neighborhoods, minimum landscape requirements are established for such Vehicular Use Areas. As per Sheet L-101 Landscape Code Requirements table, a 4,002 sq.ft. gross VUA is being proposed. Review ULDR Section 47-21.12 for landscape requirements for vehicular use areas, illustrate such requirements on plans, and provide, in tabular format, all required versus provided VUA calculations.
- 5. Current proposed plans provide specifications for new tree plantings in diameter breast height (DBH), whereas the city requires mitigation equivalency in caliper inches. Please revise as per ULDR 47-21.
- 6. Utilities and site amenities such as walkways, flagpoles, transformers, fire hydrants, sewer and water supply lines, trash enclosures, and similar items located on the site shall not be placed adjacent to, in, or under required tree planting areas, as per ULDR Section 47-21.12. Confirm with civil, site and life safety plans that utilities and site amenities are not causing conflicts with proposed landscaping and illustrate on plans. Where conflicts exist, shift the utility and/or site amenities.
- 7. Light fixtures with an overall height of more than ten feet shall be located a minimum of 15 feet away from shade trees, as per ULDR Section 47-21.12. Please specifically note and illustrate this on landscape plans.
- 8. Illustrate and label the horizontal clearance from tree trunk to edge of utility on the landscape plan. Landscaping must provide a <u>minimum</u> horizontal clearance of 5 feet for small trees and palms, and a <u>minimum</u> of 10 feet for large trees and palms from underground utilities. Please revise if in conflict.
- 9. Proposed landscaping work in the City's right of way requires engineering approval. This approval requires documents to be submitted for Engineering review. Please visit the City's website to download required document packet http://www.fortlauderdale.gov/home/showdocument?id=6372

DRC Comment Report: LANDSCAPE
Member: Mark Koenig
mkoenig@fortlauderdale.gov
954-828-7106

- 10. Utilities must be protected using a root barrier fabric wrap or equivalent. Landscape Plans must illustrate and label existing and proposed utilities in the right-of-way to confirm no utility conflicts exist, and illustrate the above setback and wrap requirement if applicable.
- 11. The City has adopted Florida Friendly Landscaping requirements into our ULDR Section 47-21. This basically means that plant material must be grouped together based on watering needs (hydrozone) and turf areas must be limited and/or consolidated to less than 50% of the landscaped area. Plant material species must be minimum 50% Florida Friendly Landscaping. Planting areas are to be irrigated on a separate zone than the turf areas so that once the plants are established, that particular zone can be shut off based on the season. The overall goal is to decrease water use through irrigation. Illustrate hydrozones of high, medium, and low on a plan, and include calculations in table.
- 12. As per ULDR 47-23.8.B.1, a twenty-foot landscape yard is required adjacent to the existing bulkhead line and shall not be used or developed for any purpose other than landscaping and the minimum amount of driveways or walkways, unless specifically approved by the planning and zoning board.
- 13. Additional comments may be forthcoming after next review of new plans and written comment responses.

#### **GENERAL COMMENTS:**

The following comments are for informational purposes. Please consider the following:

- A separate sub-permit application for Tree Removal, Relocation, and General Landscaping for site is required at time of master permit submittal. These are Landscape and Tree permit application documents different than the Broward County standard applications. Please do not apply for these at time of DRC submittal.
- 2. Note that tree removal at time of demolition will not be permitted unless the Master Permit for redevelopment has been submitted for review.
- 3. Provide separate Plumbing sub permit application for irrigation. Irrigation plans are required at time of Building permit submittal. Plans are to be in compliance with ULDR 47-21.6. A.11 and 47-21.10. Note that planting areas are to be irrigated on a separate zone than the turf areas so that once the plants are established, that particular zone can be shut off based on the season. The overall goal is to decrease water use through irrigation. Plant material must be grouped together based on watering needs (hydrozone) and turf areas must be limited and/or consolidated to less than 50% of the landscaped area. Illustrate hydrozones on planting plan and include calculations in table.

DRC Comment Report: POLICE Member: Detective Jody Weymouth jodyt@fortlauderdale.gov 954-828-6421

Case Number: UDP-S24005

#### **CASE COMMENTS:**

Please provide a response to the following:

- 1. Entry doors should be solid, impact resistant or metal and should be equipped with a 180 degree view peephole.
- 2. Residential unit entry doors should be equipped with a quality secondary deadbolt locking system and have a 180 degree peephole or view port for security.
- 3. Sliding glass windows should be equipped with burglary deterrent features such as track blocks, door pins, or similar devices.
- 4. All glazing should be impact resistant.
- 5. Units should be pre-wired for an alarm system.
- 6. Lighting and landscaping should follow CPTED guidelines.
- 7. Stairs should be egress-only at the ground level to avoid unauthorized intrusion.
- 8. Pool area should be equipped with a child proof access control feature to prevent unsupervised children access to the pool.
- 9. A CCTV system should be employed throughout the property with focus on entry/exit points, elevators, parking garage, hallways, pool, and common areas. It should be capable of retrieving an identifiable image of a person.
- 10. Emergency communication devices should be placed in the parking garage, pool and common areas. These should be easily identifiable and accessible.
- 11. Light reflecting paint should be used in parking garage to increase visibility and safety.
- 12. Elevators should be access controlled.
- 13. Parking garage should have access control and be equipped with high-speed gates or crossbars, or in ground spikes to prevent unauthorized intrusion or "piggybacking".
- 14. Fort Lauderdale Police/Fire Dispatch should be notified of access for first responders.

#### **GENERAL COMMENTS**

It is highly recommended that the managing company make arrangements for private security during construction.

Please submit responses in writing prior to DRC sign off.

DRC Comment Report: SOLID WASTE Member: George Woolweaver GWoolweaver@fortlauderdale.gov 954-828-5371

Case Number: UDP-S24005

#### **CASE COMMENTS:**

Please provide a response to the following:

- 1. Garbage, Recycling and Bulk Trash shall be provided.
- 2. Recycling reduces the amount of trash your business creates, and it is the best way to reduce monthly waste disposal costs and improve your company's bottom line.
- 3. Solid Waste Services shall be provided by a Private Contractor licensed by the City.
- 4. Solid Waste charges shall be included in the monthly maintenance fee as prescribed in owner's association documents (multi-family).
- 5. Service Days shall be: No restriction for Commercial collection. Service may not occur earlier than 7:00 am or later than 10:00 pm within 250 feet of residential.
- 6. Solid Waste Collection shall be on private property container shall not be placed, stored, or block the public street to perform service (large multifamily and commercial parcels).
- 7. Provide on the site plan a garbage truck turning radius for City review. Indicate how truck will circulate within property.
- 8. Solid waste collection shall be from a private loading dock.
- 9. Containers: must comply with 47-19.4
- 10. Dumpster enclosure: concrete pad, decorative block wall, gates hung independently, protective bollards, secondary pedestrian side entry, high strengthen apron and driveway approach, night light, hot water, hose bib, drain, low circulating ventilation for dampness, weep holes, landscaping, smooth surface walkway to accommodate wheeled containers.
- 11. Provide letter from chute company indicating make and model of proposed equipment and that it will meet the capacity needs of building. If there is going to be a trash chute please answer comments 11,12,13.
- 12. Recommend trash chute accommodate recycling.
- 13. Draw equipment on the plan to show it will fit in trash room.
- 14. Trash Room services will be handled by private collector, or Trash Room services will be done by on site personnel, or Trash Room services will be done by custodial staff.
- 15. Submit a Solid Waste Management Plan on your letterhead containing the name of project, address, DRC case number, number of units if applicable, and indicate whether it is Pre or Final DRC.
  - This letter is to be approved and signed off by the Sustainability Division and should be attached to your drawings. Please email an electronic copy to Gwoolweaver@fortlauderdale.gov. The letter should include an analysis of the expected amounts of solid waste and recyclables that will be

DRC Comment Report: SOLID WASTE Member: George Woolweaver GWoolweaver@fortlauderdale.gov 954-828-5371

generated (if different from current capacity), and containers requirements to meet proposed capacity.

 Community Inspections will reference this Solid Waste Plan for sanitation compliance issues at this location.

# **GENERAL COMMENTS**

The following comments are for informational purposes. Please consider the following prior to submittal for Final DRC:

Please provide specific details of solid waste and recycling collection per building

DRC Comment Report: TRAFFIC ENGINEERING Member: Benjamin Restrepo P.E.

brestrepo@fortlauderdale.gov 954-828-4696

Case Number: UDP-S24005

#### **CASE COMMENTS:**

- 1. All proposed back sidewalks shall be placed against the property line.
- 2. Show inbound and outbound stacking requirements from the property line to the first conflict point according to Section 47-20.5 General design of parking facilities for each proposed driveway. Please note that if there is a proposed gate at the ingress and egress points for this development, the gate will be considered the first conflict point.
  - a. The minimum inbound and outbound stacking requirements is one (1) space off Intracoastal Dr, the stacking measurement starts at the back of proposed sidewalk and measured into the site. A drive aisle conflicts with this requirement.
- 3. For a development which generates less than five hundred (500) trips per day, a lesser number of stacking spaces may be authorized by the reviewing authority based on a traffic impact statement prepared by a licensed engineer which indicates that characteristics of the proposed use or abutting right-of-way support a determination that the need for stacking spaces is less than that required by the ULDR. These characteristics may include, but are not limited to, the following:
  - a. A deceleration lane will be located at the driveway, or
  - b. The peak hour directional traffic volumes on the abutting right-of-way do not coincide or conflict with peak hour usage on the site, or
  - c. Characteristics of the proposed use such as low traffic generation or low turnover of parking spaces support a finding that the number of stacking spaces provided will be sufficient to protect the safety of those traveling on and off site.
- 4. Decrease the proposed southern driveway so that it is a maximum 14 feet wide.
- 5. Per ULDR Section 47-2.2.Q, show and label sight triangles as appropriate for safe and adequate access of drivers and pedestrians, on the Site Plan, Landscape Plans, and Civil Plans: intersections of driveways with streets and alleys (10' measured from intersection point of pavement edges), alleys with alleys (15' measured from intersection point of extended property lines), and streets with streets (25' measured from intersection point of extended property lines), and streets with streets (25' measured from intersection point of extended property lines). The request for reduction of sight triangle dimensions is subject to review by the City Engineer on a case-by-case basis. Per ULDR Section 47-19.1.E, no accessory use or structure shall be permitted within a sight triangle except as provided in ULDR Section 47-35.
- 6. Provide a 10' X 10' sight triangle at the proposed driveways starting at the back of sidewalk and driveway through lanes intersection points, no structures or obstructions shall be placed in this sight triangle. This sight triangle is required to provide clear visibility of the drivers exiting the driveway being able to see the pedestrians walking on the sidewalk against the building.
- 7. For handicapped parking stalls, pursuant to Florida Statute 553.5041, each parking space must be at least 12 feet wide. Parking access aisles must be at least 5 feet wide and must be part of an accessible route to the building or facility entrance. The access aisle must be striped diagonally to designate it as a no-parking zone. Handicap Parking spaces shall be level, no more than a 2% slope. Handicap people shall not be directed to travel behind parked vehicles to access the building. Adjust the proposed Handicap parking to meet the criteria listed above.

DRC Comment Report: TRAFFIC ENGINEERING
Member: Benjamin Restrepo P.E.

brestrepo@fortlauderdale.gov 954-828-4696

8. All internal circulation and queuing areas must be designed to accommodate the turning radii of the vehicles that will be using the site. Provide auto turn vehicular paths to depict how the ground floor site circulation will work.

- 9. Any proposed drainage well, manhole, pull box etc. installed in the sidewalk must be flat, ADA compliant and not impact the effective width of the sidewalk clear path.
- 10. Ensure all access points, sidewalks, walkways, and curb cuts are unobstructed and ADA accessible with appropriate slopes and detectible warning devices and indicate on the site plan. This includes all access to/from the site entrance. Add the dimension, clearances, and slopes of the walkways.
- 11. Additional comments may be provided upon further review.

# **GENERAL COMMENTS**

Please address comments below where applicable.

- 1. The City's Transportation & Mobility Department encourages the use of sustainable materials such as permeable pavement and electric car charge stations and installation of multimodal facilities such as bicycle pump stations and bike lockers.
- 2. Please note that any work within the City's right-of-way will require an MOT approved by Transportation and Mobility and Engineering for permitting. Any full closures of roadways, alleys, or sidewalks that are over 72 hours will require a Revocable License Agreement (RLA) with the City of Fort Lauderdale.

Member: Yvonne Redding yredding@fortlauderdale.gov 954-828-6495

Case Number: UDP-S24005

#### CASE COMMENTS:

Please provide a response to the following:

- 1. Pursuant to State Statute 166.033(1) the application must be deemed approved, approved with conditions, or denied within 180 days of completeness determination, on or before *May 15, 2024*, unless a mutually agreed upon time extension is established between the City and the applicant. Please provide a statement requesting and agreeing to a waiver of these timeframes, or request a specified amount of additional time to address the comments and provide sufficient time for review and approval. Failure to meet the applicable timeframe or request an extension may result in the application being denied by the City and the applicant may be required to refile a new application and fees to proceed.
- 2. The site is designated Residential "High" on the City's Future Land Use Map. The proposed use is permitted in these designations. This is not a determination on consistency with Comprehensive Plan Goals, Objectives and Policies.
- 3. The proposed project must be consistent with the latest recorded plat restrictions. Provide a Plat Determination Letter from Broward County Planning Council verifying whether the property needs to be platted or re-platted by following the <u>Platting Determination Submittal Requirements</u> or contact the Broward County Planning Council, at (954) 357-6695. If a plat note or non-vehicular access line (NVAL) amendment is needed, a separate application is required, which is reviewed administratively and can be found here: <u>Administrative Review Application</u>.
- 4. Pursuant to Public Participation requirements of Unified Land Development Regulations (ULDR), Sections 47-24.1.F.14 and 47-27.4.A.2.c, the applicant must complete the following:
  - a. Prior to submittal of an application to the Planning and Zoning Board (PZB), the applicant shall:
    - i. Provide notice via e-mail and regular mail to the official city-recognized civic organization(s) within 300 feet of the proposed project, notifying of the date, time and place of applicant's project presentation meeting to take place prior to the PZB meeting (a listing of officially-recognized neighborhood associations is provided on the City of Fort Lauderdale website: https://www.fortlauderdale.gov/government/departments-a-h/city-manager-s-office/office-of-neighbor-support/neighborhood-associations); and,
    - ii. Provide notice via mailed letter to property owners whose real property is located within 300 feet of the proposed project, notifying of the date, time and place of applicant's project presentation meeting to take place prior to the PZB meeting.
  - b. The applicant shall conduct the public participation meeting(s) a minimum of 30 days prior to the PZB. This date and location of the meeting are at the discretion of the applicant. Once the meeting(s) is conducted, the applicant shall provide a written report letter to the Department of Sustainable Development, with copy to subject association(s), documenting the date(s), time(s), location(s), number of participants, presentation material and general summary of the discussion after a public participation meeting(s). The report letter shall summarize the substance of comments expressed during the process and shall be made a part of the administrative case file record. A minimum of ten (10) days prior to the PZB meeting, the applicant shall execute and submit an affidavit of proof of public notice to the Department.
- 5. Provide the following graphics and ensure the proposed project is in scale with neighboring buildings and only existing or proposed structures are shown in all renderings. To ensure that graphics accurately portray the project in scaled proportion to its surroundings, provide a vertical benchmark (power pole, adjacent building, etc.) and indicate the measurements for comparison. In addition, include the

Member: Yvonne Redding yredding@fortlauderdale.gov 954-828-6495

following verification statement on all provided renderings: "This 3-dimensional representation of the proposed development is true and accurate relative to the height, width and length of any adjacent or proximate existing structures."

- a. Provide a context plan of general area indicating proposed development and all nearby properties with structures outlined, and uses and heights labeled. On context plan, indicate and dimension setbacks, drive isles, public sidewalks, crosswalks, and bus stops.
- b. Provide context elevations (north/south and east/west) indicating proposed project and nearby properties, including those across adjacent streets and/or waterways. Dimension the height, length, and width of all structures, setbacks, drive isles, landscaping, etc. in order to ascertain the relationship the proposed development will have on the surrounding properties.
- c. Provide pedestrian level perspective renderings clearly indicating how the proposed development will be perceived from a pedestrian perspective, as viewed along the public realm. Include building details, outdoor seating and proposed landscaping;
- d. Provide detail of ground floor elevations with scale no less than ¼" = 1'. All pertinent details (awnings, windows, etc.) should be dimensioned. Include specifications, and/or photographic examples of proposed materials. Eye level perspectives of the ground floor should include outdoor seating and pedestrian walkways and proposed landscaping;
- e. Provide a shadow study indicating shadows at 9 am, 12 pm, and 4 pm for the Winter Solstice (December 22) and Spring Equinox (March 21). Indicate property lines and indicate shadow spillover beyond property lines. Study must be in context and scale with the surrounding area, and should show adjacent lots, streets, neighboring buildings, pools, etc. Indicate if any parks or open space will be impacted;
- f. Provide a night-time rendering of the proposed project elevations.
- 6. Pursuant to Section 47-23.8, Waterway Use, provide a narrative explaining how the proposed project, specifically the proposed height and massing "preserves the character of the neighborhood, harmonizes with other development in the area, and protects and enhances the scenic quality of the waterway".
- 7. Pursuant to Section 47-23.8, a 20-foot landscaped yard is required adjacent to the existing bulkhead line. The required twenty 20-foot yard shall not be used or developed for any purpose other than landscaping and the minimum amount of driveways or walkways reasonably necessary to serve the waterfront uses, unless specifically approved by the Planning and Zoning Board. The proposed encroachment into the 20-foot landscape area will require approval by the Planning and Zoning Board. It appears that the upper levels of the building cantilever over the required landscape yard, please provide the encroachment request as well as the proposed pool, pool deck and retaining walls.
- 8. Revise Modification of Required Yards Narrative to provide correct required setbacks as "half the height of the building", not the minimum setbacks indicated in Sec. 47-5.38, Table of Dimensional Requirements for the RMH-60 district. Narrative must correctly describe nature of request. This should be corrected throughout the narrative and plans, including the site data table. Please provide a setback table which reflects the measurements to the building face, enclosed and unenclosed balconies, architectural features, entrance canopy, and the podium.
- 9. Pursuant to UDLR Section 47-19.2.b., Architectural features such as eaves, cornices, unenclosed balconies with open railings, window sills, awnings, chimneys, bay windows, and dormers accessory to a residential use are permitted to extend into a yard area a maximum distance of three (3) feet from the face of the building, or one-third (1/3) of the required yard, whichever is less. Unenclosed balconies with open railings may extend into the front yard a maximum distance of five (5) feet from the face of the building and may extend the entire linear length of the front facade. Accessory uses which

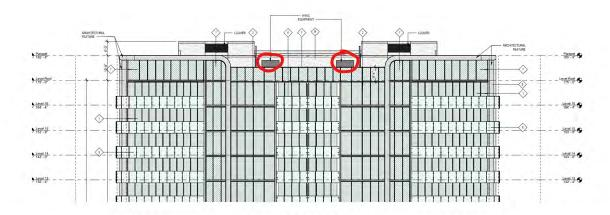
Member: Yvonne Redding yredding@fortlauderdale.gov 954-828-6495

encroach into any yard area, excluding unenclosed balconies encroaching into the front yard, are permitted to have a total combined linear facade length not greater than twenty (20) percent of the total linear length of the facade to which they are attached. Items such as windowsills or belt courses which extend six (6) inches or less into the yard area shall not be considered for the length limitation. Eaves shall not be subject to the length limitation. Please provide a plan sheet showing the allowed encroachment with the additional requested encroachments, to properly depict the request.

- 10. Applicant shall provide additional screening within the garage to shield interior garage lighting and install a solid surface along the east elevation to screen vehicular lights facing the waterway. Provide additional detail information regarding the perforated metal garage screening to show it will not allow light through the perforation and that the vehicles are not visible behind the screening.
- 11. Provide the following changes on site plan:
  - a. Reduce the width of the south ingress driveway.
  - b. Show the detectable warning treatment shown on civil sheet (C3.00)
  - c. Align the new 5-foot sidewalk with the project to the north (Aquablu Tower).
  - d. Indicate height of all proposed retaining walls.
  - e. Revise the site data table as it pertains to the required setbacks, as ½ height of the building.
  - f. If any, show proposed fencing along the property lines.
  - g. Indicate height of FPL unit screening and provide detail of materials.
  - h. Indicate all adjacent building footprints, indicating their uses and heights, and dimension approximate setbacks.
  - i. Indicate all utilities (both above and below ground) that would affect the proposed planting or landscape plan. Overhead lines (if any) should be placed underground.
  - j. Clearly label on site plan the location of enclosure(s), dumpster(s), recycling area(s), containers, etc. as applicable relating to Solid Waste / Recycling. Indicate on the plans where users' accessibility is accommodated for all container areas.
- 12. Provide the following changes on the roof plans:
  - a. Remove the lobby and roofed area around the elevator and mechanical equipment shown on the roof plan (AR-108). If the option is to keep the lobby and roofed area, please include it in the height and as part of the yard modification request.
  - b. Provide height of proposed partition between roof terrace spaces on roof plan (AR-108).
  - c. Clarify perspectives shown on roof detail (AR-305).
  - d. Provide a detailed emergency evacuation plan for the roof and amenity deck including shading devices and furniture, and planters. The items located on the roof must not be affixed to the roof or parapet walls.
  - e. Provide a dash line behind the parapet wall showing the location of all the mechanical equipment.
  - f. The HVAC units (circled in red), are required to be screened.

DRC Comment Report: URBAN DESIGN & PLANNING Member: Yvonne Redding

yredding@fortlauderdale.gov 954-828-6495



- 13. Discuss and consider the following design modifications:
  - a. In order to allow for greater interplay of light and air, step back the tower to create a more slender tower perpendicular to the shoreline.
  - b. In order to bring visual interest and break up the massing on the east façade, provide similar façade treatment as provide on the west façade facing Intracoastal Drive. Provide on the east façade a similar tower setback located at the center of the building facing west (image below).
  - c. Additional fenestration and articulation should be added to the ground floor level facing north and south.



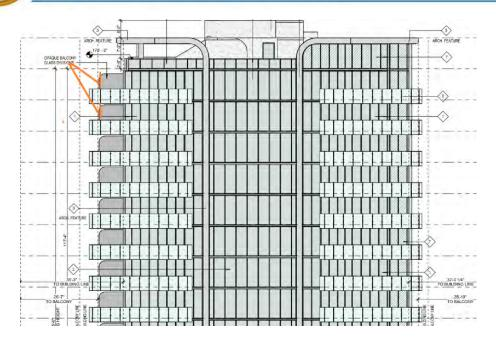


- 14. Provide the following changes on elevations:
  - a. Accurately measurement to the edge of balconies.
  - b. The proposed building line should be measured to the opaque glass dividers on the balconies as these are not deemed architectural features.

DRC Comment Report: URBAN DESIGN & PLANNING Member: Yvonne Redding

yredding@fortlauderdale.gov

954-828-6495



- c. Accurately depict the proposed partitions between the units on the renderings. Provide details of opaque glass dividers.
- d. In order to show correct height of building, indicate ground floor elevation as per FEMA regulations and dimension to top of roof level railing as roof is designed for habitable space.
- 15. Provide a vehicle turning template, include the typical truck type anticipated for service and refuse pick-up.
- 16. Effort should be made to wrap parking in habitable space. Where structured parking must be exposed, exceptionally creative solutions should be explored in order to mitigate visual effect of parking garage. Provide detail drawings, including sections, of the proposed garage screening on east elevation. Show material types and color, including any proposed grill/vision barriers. Indicate type of lighting and noise consideration. Indicate where ventilators will be placed on plans. The renderings depicting the mechanical equipment and the garage screening appears to be transparent. Provide additional renderings to accurately depict the screening.
- 17. Provide spot elevations on the roof plan. Roof mounted structures such as air conditioners and satellite dish antennae shall be required to be screened with material that matches the material used for the principal structure and shall be at least six (6) inches high above the top most surface of the roof mounted structure.
- 18. If docks are proposed, application may need to be presented to the Marine Advisory Board. Contact Andrew Cuba, Supervisor of Marine Facilities (954-828-5236) to confirm. Note that presentation to the Marine Advisory Board will need to occur prior to Planning and Zoning Board.
- 19. Discuss all newly proposed seawalls, any repair to existing seawalls and/or re-location of existing seawalls with Engineering Representative.
- 20. The City's Vision is to support sustainable infrastructure. Consider employing green building practices throughout the project such as, but not limited to; charging stations, tank-less water heaters, rain

Member: Yvonne Redding yredding@fortlauderdale.gov 954-828-6495

collection systems, pervious pavement where appropriate, bio-swales, Florida Friendly™ plant materials, solar panels and green roofs.

- a. Please email Karen Warfel at <a href="mailto:kwarfel@fortlauderdale.gov">kwarfel@fortlauderdale.gov</a> for more information on bicycle parking standards and to obtain a copy of the Association of Pedestrian and Bicycle Professionals [APBP] Bicycle Parking Guidelines and Broward County End-of-Trip Bicycle Facility Guide.
- 21. Staff reserves the right to provide additional comments based on applicant's revised plans and responses. An additional follow-up coordination meeting may be needed to review project changes necessitated by the DRC comments.
- 22. If a temporary construction is needed for this project, provide the details and location of the trailer on a separate site plan, to avoid additional review in the future. Verify details and location with the Building Representative.
- 23. Pursuant to UDLR Section 47-19.2.GG, if a temporary construction staging/sales area is needed for this project which cannot be accommodated on the development site, this approval requires a Site Plan Level I permit, then forwarded to the Property and Right-of-Way committee for review and subject to a 30-day City Commission call-up period.
- 24. Provide a preliminary construction staging plan which includes anticipated hours of operation on site, debris mitigation plan, and map indicating where crane operations and employee and/or equipment parking and storage will be placed. A revocable license application and a traffic circulation plan may be required if the sidewalk or right-of-way requires to be closed at any time, which should be filed under a separate application and coordinated through the City's Maintenance of Traffic (MOT) process.
- 25. Please provide total park impact fee amount due. Park impact fees are assessed and collected at time of permit per each new hotel room and dwelling unit type. An impact fee calculator can be found at: http://ci.ftlaud.fl.us/building\_services/park\_impact\_fee\_calc.htm.
- 26. This project is subject to the requirements of Broward County Public School Concurrency. The City will notify the School Board Superintendent or designee of this proposal. Prior to submitting an application for placement on a Planning and Zoning Board or City Commission agenda, a written response from the School Board must be provided to the project planner. In addition, no residential development application shall receive final DRC approval without proof and confirmation from the School District that the residential development is exempt or vested from the requirements of public school concurrency, or a School Capacity Availability Determination (SCAD) letter that confirms that capacity is available, or if capacity is not available, that mitigation requirements have been satisfied.

# **GENERAL COMMENTS**

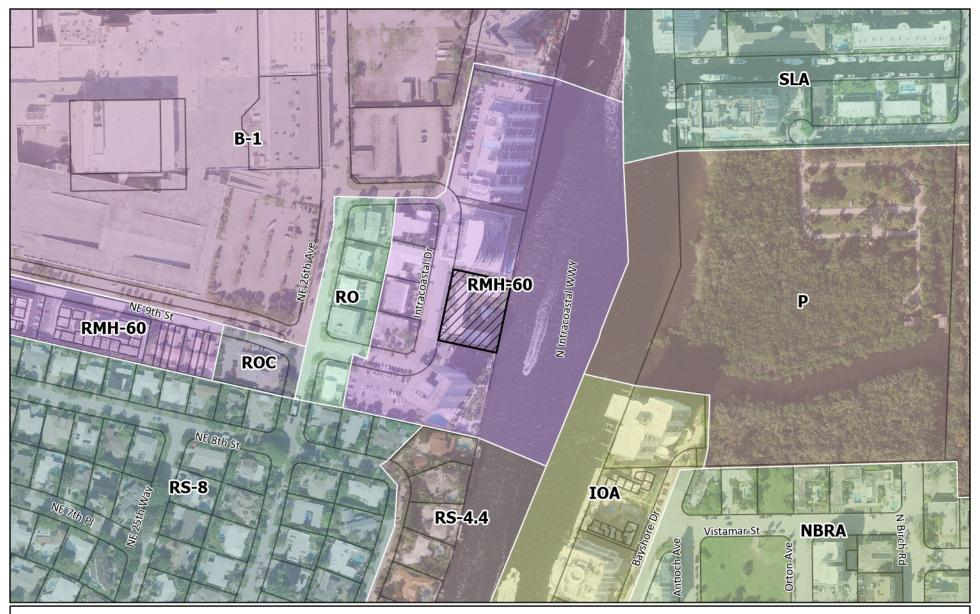
The following comments are for informational purposes.

Please consider the following prior to submittal for Final Development Review Committee (DRC):

- 1. Provide a written response to all DRC comments within 120 days.
- 2. Please be advised that pursuant to State Statute, Section 166.033, development permits which require a quasi-judicial or public hearing decision, must be completed within 120 days, unless an extension of time is mutually agreed upon between the City and the applicant.

Member: Yvonne Redding yredding@fortlauderdale.gov 954-828-6495

- 3. For additional information regarding incorporation of wireless capabilities into the project in initial planning stages, please contact the applicable utility provider.
- 4. All construction activity must comply with Code of Ordinances, Section 24-11, Construction sites. Contact Noel Zamora, Structural Plans Examiner (954-828-5536) to obtain his signature on the final DRC plans.
- 5. Additional comments may be forthcoming at the DRC meeting. Please provide a written response to all DRC comments.



UDP-S24005 - 900 INTRACOASTAL DR.

